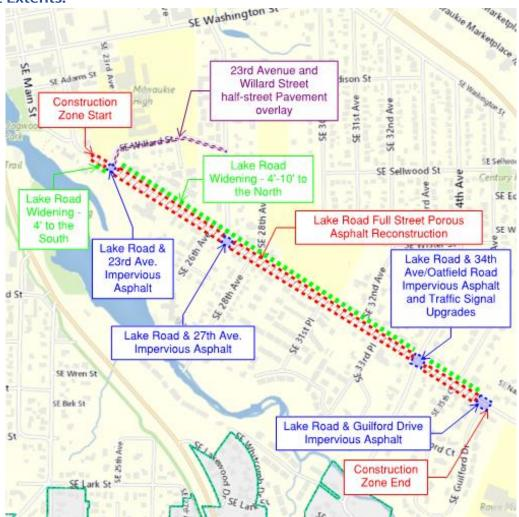


Lake Road Widening Fact Sheet

Project Overview:

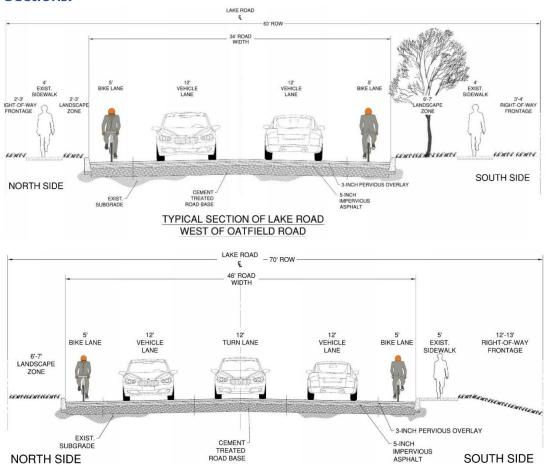
Lake Road widening is a project to be constructed during Summer through Fall 2020 and consists of widening the street to accommodate existing travel lanes and add two 5' bike lanes. Most of the widening will be 4-feet, but up to 10-feet in some locations. Traffic signal upgrades at the intersection of SE 34th Avenue/Oatfield and Lake Road will be included as part of this project. Approximately 20 utility poles will be relocated out of the new curb line on the North side of Lake Road. Sidewalks will be replaced only where roadway widening requires this to occur. The road reconstruction will consist of a porous pavement overlay to treat stormwater and reduce road noise and spray, the first of its kind in the City. All improvement work will be within city-owned right-of-way, although some impacts to private driveways may occur to ensure connecting grade transitions are smooth.

Project Extents:

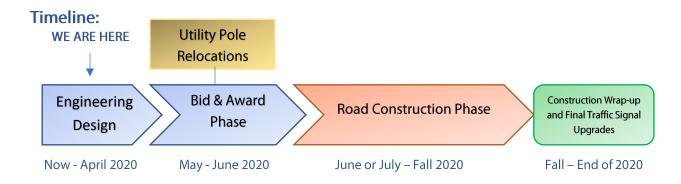




Road Sections:



TYPICAL SECTION OF LAKE ROAD EAST OF OATFIELD ROAD



Contact:

To request further information, contact Stephen McWilliams at: mcwilliamss@milwaukieoregon.gov

Keep up to date on the Lake Road project by regularly visiting the Lake Road project page: https://www.milwaukieoregon.gov/engineering/lake-road